# Humboldt County Transportation Services Guide

for public transit and human services transportation



## Table of contents

How to use this guide	back cover
Online tool for trip planning	back cover

Fares	.4
How to ride the bus	.5
Bike and ride	.6
Riding with limited mobility	.6
Maps	

•	
County overview	4
Willow Creek	14
McKinleyville	15
Arcata	16
Blue Lake	18
Eureka	19
Manila	22
Spruce Point - Fields Landing - CR	22
Loleta - Fernbridge	22
Fortuna	23
Rio Dell - Scotia	24
Redway & Garberville	24
County: Human Services Transportat	ion25

### Timetables

RTS Mainline: Southbound (Weekday)8
RTS Mainline: Northbound (Weekday)10
RTS Mainline: Southbound (Saturday)12
RTS Mainline: Northbound (Saturday) 13
RTS Extension (Willow Creek)14
Klamath-Trinity Non-emergency Transportation14
Arcata and Mad River Transit System 17
Blue Lake Rancheria Transit System 18
Eureka Transit Service20-21
Demand-response, flexible, and specialized

### services

County-wide map	.25
Humboldt Bay Area	.26
Southern Humboldt	.27
Financial assistance	.27

Cover photo by Jarad Petroske

## Transit services

### **Humboldt County**

### **Redwood Transit System (RTS)**

Includes Mainline, Willow Creek Extension, and Southern Humboldt Transit System services. Inter-city service between Garberville and other Southern Humboldt locations, Scotia, Fortuna, Loleta, Fields Landing, Eureka, Arcata, McKinleyville, Westhaven, and Trinidad.

www.redwoodtransit.org 707-443-0826

### **Eureka Transit Service (ETS)**

www.eurekatransit.org 707-443-0826

### Arcata and Mad River Transit System (AMRTS)

www.arcatatransit.org 707-822-3775

### Blue Lake Rancheria Transit System (BLRTS)

Service between Blue Lake and Arcata

bluelakerancheria-nsn.gov/boTransit.html 707-668-5101

### Klamath-Trinity Non-emergency Transportation (KT-NET)

530-629-1192

### **Human service transportation**

See directory, page 23.

### **Out-of-county transit services**

### **Redwood Coast Transit (RTC)**

Mon-Fri twice-daily round-trips between Arcata and Crescent City.

www.redwoodcoasttransit.org 707-464-9314

### **Trinity Transit**

Mon, Wed, Fri service from Willow Creek to Weaverville and Redding.

www.trinitytransportation.org 530-623-LIFT

### Amtrak

Daily service to/from Martinez. Northern-most Humboldt stop is the Arcata Airport.

www.amtrak.com 800-USA-RAIL

### Greyhound

Daily service to/from Arcata connecting to the San Francisco Bay Area.

www.greyhound.com 800-231-2222

### Humboldt County Transit: Overview

### Highway Redwood Transit System (RTS) Route Redwood Transit System (RTS) Extension Trinity Transit Klamath Trinity Non-Emergency Transportation (KT-NET) Redwood Coast Transit (RCT) RTS Service Available 96 O Multi-Line Stop 101 Weitchpec O RTS and Municipal Service Available Serviced by other transit systems ----- Greyhound & Amtrack Trinidad Westhaven Arcata/Eureka Airport (ACV) Willow Creek PG 15 McKinleyville **PG 14 PG 18** Arcata 0 Blue Lake Manilla PG 22 PG 16 Eureka Spruce Point King Salmon **PG 22** ields Landing lege of he Redwoods Loleta. **PG 22** Fortuna Ferndale PG 23 Rio Dell PG 24 Scotia Weott Myers Flat Miranda Redway PG 24 NA Garberville 10 Miles 5 0 10 Kilometers Ò 5

## Fares

### Mainline RTS service (Scotia/Trinidad)

		Multi-ride rate	Monthly
Fare type	1 ride	(Transit pass)	pass
Adult (18-62)	\$2.50	\$1.50	\$50
Youth (3-17)	\$2.25	\$1.25	\$45
Senior (62+)	\$2.25	\$1.25	\$45
Disabled (with valid ID card)	\$2.25	\$1.25	\$45

#### Other fares:

In-town \$1.50 - cash only (rides taking place inside only 1 city) Day Passes \$4.00 - give you unlimited travel anywhere between Scotia and Trinidad. See purchasing passes, below.

Southern Humboldt Transit System			
Multi-ride rate Monthly			Monthly
Fare type	1 ride	(Transit pass)	pass
GARBERVILLE/EUREKA INTERCITY SERVICE			
Adult (18-62)	\$4.50	\$3.00	\$90
Youth (3-17)	\$4.00	\$2.50	\$80
Senior (62+)	\$4.00	\$2.50	\$80
Disabled (with valid ID card)	\$4.00	\$2.50	\$80

#### LOCAL SOUTHERN HUMBOLDT SERVICE

Adult (18-62)	\$1.25	\$1.00	
Youth (3-17)	\$1.00	\$0.75	
Senior (62+)	\$1.00	\$0.75	
Disabled (with valid ID card)	\$1.00	\$0.75	

RTS Extension: Willow Creek service			
Fana fuma	4	Multi-ride rate	Monthly
Fare type	1 ride	(Transit pass)	pass
Adult (18-62)	\$3.50	\$2.50	\$70
Youth (3-17)	\$3.00	\$2.00	\$65
Senior (62+)	\$3.00	\$2.00	\$65
Disabled (with valid ID card)	\$3.00	\$2.00	\$65

Eureka Transit Service			
Fare type	1 ride	Mult-ride rate (Transit pass)	Monthly pass
Adult (18-62)	\$1.40	\$1.10	\$43
Youth (3-17)	\$1.10	\$0.80	\$38
Senior (62+)	\$1.10	\$0.80	\$38
Disabled (with valid ID card)	\$1.10	\$0.80	\$38

Arcata and Mad River Transit System			
		Multi-ride rate	Monthly
Fare type	1 ride	(Transit pass)	pass
Adult (18-62)	\$1.40	\$0.75	\$30
Youth (3-17)	\$0.75	\$0.60	\$25
Senior (62+)	\$0.75	\$0.60	\$25
Disabled (with valid ID card)	\$0.75	\$0.60	\$25

### Klamath-Trinity Non-emergency Transportation

Fare type	1 ride	Day pass	tickets	
<b>BETWEEN WILLOW CREEK</b>	AND HOOF	PA		
Adult	\$2.00	\$3.00	\$13	
Reduced	\$1.75	\$2.75	\$12	
BETWEEN WILLOW CREEK	AND WEIT	CHPEC		
Adult	\$3.00	\$4.00	\$17	
Reduced	\$2.75	\$3.75	\$16	
BETWEEN HOOPA AND WEITCHPEC				
Adult	\$2.00	\$3.00	\$13	
Reduced	\$1.75	\$2.75	\$12	

KT-NET reduced fares for youth (3-12), senior (62+), and disabled (with valid ID)

#### **Regional transit passes**

\$10 or \$20 stored value magnetic media cards that allow you to ride the four regional transit systems at a discounted rate.

Your magnetic pass can be used on any system at any time. Just swipe the card when you board the bus and it will deduct the correct discounted rate for that system. Let the driver know if you are entiled to a reduced fare before you board.

#### Day passes & month passes

Day & Month Passes are valid for unlimited rides until the date and time of expiration printed on the back of the pass. Each time you wish to use the pass after purchasing it, simply swipe it through the card reader.

### Transfers

Free transfers are provided between routes of the same system for a single trip. No free inter-agency transfers are available. For example, if you transfer from one ETS to another ETS route, then the transfer is free. However, for a transfer from Redwood Transit System to the Eureka Transit Service, passengers are required to pay the full one-way fare when boarding the ETS bus.

Tell the driver you want a transfer when you board the bus. You can only get a transfer upon boarding. To use a transfer when you board a bus on another route simply insert it into the card reader. When you hear a beep the transfer is recognized as valid and you may proceed to board the bus.

#### **Purchasing passes**

You can puchase passes online with a credit card and have them mailed to you. See the HTA online store (*www.hta.org*).

You can purchase passes from the bus driver using cash. Important note: If you are not paying a cash fare do not put your money in the farebox until you tell the driver what you want to buy. You will not be refunded for money placed in farebox accidently.

Passes can also be purchased at the Humboldt Transit Authority office at 133 V Street in Eureka using Visa, Mastercard, or a personal check. Passes can also be purchased at the Arcata Transit Center at 925 E Street, Arcata.

#### Using the fareboxes

Have your exact fare ready to insert into the farebox before boarding the bus. Neither the driver nor the new farebox can make change or refund money put into the farebox by accident.

Paper money (bills) - Feed unfolded bills into the bill slot. The farebox will not accept bills larger than \$20.

Coins - Drop coins, one at a time, into the coin slot. Coins accepted are: nickels, dimes, quarters, halves & small dollar coins. Fareboxes do not accept pennies or large dollar coins.

A digital display shows the exact amount deposited. When you hear a beep you have paid the correct fare and may proceed to board the bus. If you are entitled to a reduced cash fare be sure to tell the driver before you place your money in the farebox.

#### Humboldt State University students ride RTS, ETS, AMRTS free

Matriculated Students: If you are registered for the current semester, swipe your HSU ID card in the card reader as you board the bus for a free "Jack Pass" ride. Extended Ed students, OLLI students, faculty, and staff may purchase the Jack Pass privilege to be linked to their ID card each semester at HSU's Student and Business Services Building (SBSB).

#### College of the Redwoods students ride with discounts

Inquire with parking and transportation services for further information.

Use "commuter checks" to apply tax-free income to commuter expenses

For more information, see www.hta.org/commuter\_benefits.html

## How To Ride The Bus

## Simple steps you can follow that help make your trip a safe one:

- Plan your route ahead of time.
- Locate your origin and destination bus stops prior to your first day of commuting on the bus.
- Get to the bus stop at least five minutes early. If you're sitting on a bench, stand when you see the bus approaching to signal the driver to stop.
- Never walk directly in front of or behind a bus. The operator and other drivers may not see you.
- Check the headsign listed above the windshield to make sure you board the right bus.
- Have your correct fare ready. Drivers cannot take checks and do not carry change.
- When the bus arrives, step aboard through the front door. If you need any assistance with a connecting route, ask the driver. Once completed, find a comfortable location for your ride.
- In slippery winter conditions, be extra careful getting on and off the bus.
- Depending on the bus, there may be different mechanisms to request your stop. As your stop approaches, press the yellow strip or pull the signal cord located along the interior windows. You will hear a chime and see the "stop requested" sign illuminate. This signals the driver to stop at the next stop.
- Exit through the rear door.

### **Bus stop locations**

Bus stop signs are installed for most stops on Redwood Transit System, Arcata and Mad River Transit, and Eureka Transit Service routes. These signs indicate where to wait for and board the bus. On Redwood Transit System the bus headsign will display the location farthest north or south that the bus will travel. Since there may be other people standing by the stop who do not want to ride the bus, be sure to wave at the bus as it approaches. Flagging eliminates unnecessary stops and enables faster, more efficient service.

### **Bike racks**

RTS buses are all equipped with bike racks in front of the bus, each holding two bikes. See "How to bike and ride on Redwood Transit System," next page for more information on how to utilize these racks. ETS and AMRTS buses do not have bike racks.

#### On the bus

- Keep the aisle clear of tripping hazards such as bags, backpacks, and briefcases.
- Stand back from the front of the bus so the operator has a clear view of the doorway and mirrors.
- Sit where you can see your upcoming stop.

For safety reasons, you cannot go barefoot on the bus, nor wear skates or rollerblades.

### Children

- Take extra care when traveling with young children. Hold their hand when boarding and exiting. Keep them seated to avoid falls and bumps, and watch that they don't put their hands and head out the window.
- Hold strollers securely, put on their brakes and keep the aisle clear, or hold your child and fold the stroller.

### Lost and found

Please check your seat before leaving the bus and make sure you have all your belongings. However, if you do leave something on RTS or ETS, you may call the HTA office at (707) 443-0826. For Arcata and Mad River Transit, phone (707) 822-3775. Every attempt will be made to recover your lost item. Items will be kept up to 30 days, so please pick up your items within that time.

### Reduced fares for seniors & disabled

Reduced fares on fixed route buses are available to senior citizens and disabled persons who have been certified. Forms are available at the HTA office. I.D. cards from other systems will be honored.

### We can help

- If you feel uncomfortable because of other individuals onboard, or are unsure about stops and bus riding logistics, sit near the front of the bus.
- If you're lost or feel sick, harassed or threatened, speak to the operator who will help or radio for help.

If you have any concerns please call HTA at 707-443-0826.

### Redwood Transit System Mainline holidays

New Year's Day	No service
Martin Luther King, Jr. Day	Saturday service
Memorial Day	Saturday service
Labor Day	Saturday service
Independence Day	No service
Thanksgiving Day	No service
Day after Thanksgiving	Saturday service
Christmas Day	No service
Day after Christmas	Saturday service

### RTS Willow Creek Extension and Southern Humboldt Transit System holidays

New Year's Day	No service
Martin Luther King, Jr. Day	No service
Memorial Day	No service
Labor Day	No service
Independence Day	No service
Thanksgiving Day	No service
Day after Thanksgiving	No service
Christmas Day	No service
Day after Christmas	No service

### Eureka Transit Service holidays

New Year's Day	No service
Martin Luther King, Jr. Day	Saturday service
Memorial Day	Saturday service
Labor Day	Saturday service
Independence Day	No service
Thanksgiving Day	No service
Day after Thanksgiving	Saturday service
Christmas Day	No service
Day after Christmas	Saturday service

### Arcata and Mad River Transit holidays

New Year's Day	No service
Martin Luther King, Jr. Day	Saturday service
Memorial Day	Saturday service
Labor Day	Saturday service
Independence Day	No service
Thanksgiving Day	No service
Day after Thanksgiving	Saturday service
Christmas Day	No service

## How to bike and ride on Redwood Transit System

1. When the bus approaches and stops, have the bike ready to load, then let the driver know that you will be loading a bike.


2. Approaching from the curbside, lower the rack with one hand while supporting the bike with the other hand.

3. After lowering the rack, place the bike into either of the rack's wheel wells. Both bike positions are completely independent of each other, making it easy to load in seconds.

4. After the bike is positioned in the rack's wheel wells, pull the support arm out and up over the front tire of the bike. The rack contacts the bicycle's tires only, no contact is made with the bicycle frame.

5. After quickly raising the support arm up and over the front tire, be ready to board the bus. Bikes should be loaded from the front or curbside of the bus for safe, efficient operation.

If bike racks are full: Ask the driver if you make bring your bike onboard. Whether you may transport your bike onboard depends on driver discretion and available onboard space. It is illegal for anything to block the aisles of a transit bus.



## Information for riders with limited mobility

If you use a wheelchair or scooter, or have limited mobility, you can ride transit.

- All buses and transit centers are fully accessible.
- You can board ETS, RTS, and AMRTS directly from the station platform. Buses have a ramp that extends for easier boarding if you need it.
- Buses are equipped with either a boarding ramp or power lift. Some of our buses are low-floor buses that can "kneel", lowering the first step closer to the curb for easier boarding. Just ask the operator.
- All buses have priority seating areas inside by the door for seniors and riders with limited mobility, and spaces for mobility devices.

### Types of mobility devices allowed

### Wheelchairs and Scooters

The power lifts on buses can hold mobility devices up to 30 inches wide and 48 inches long, weighing less than 600 pounds when occupied.

### Scooters

You can bring an electric scooters on the buses as long as they meet the same physical specifications of a common wheelchair. If your electric scooter cannot be properly secured, the driver will ask that you place your mobility device in the space provided on the bus.

### Straps for mobility devices on buses

We offer special straps that attach to the corners of your mobility device, making securing your mobility device on the bus easier and faster. For more details call 707-443-0826 or email info@hta.org.

### **Riders Who are Blind or Low-Vision**

If you are blind or have a vision impairment, you can ride transit.

- All ticket machines have audio/indicators for inserting bus tickets.
- All of the electronic media has a 'side cut' for visually impaired persons so they can identify which direction to slide the card.
- Bus drivers announce major bus stops and transfer points. (You can also ask your operator to announce when your specific stop is coming.)
- Service animals are permitted on all buses. Learn more about bringing your service animal on board.

### **Travel Aids Available**

- Local: Rose Communication Services provides training and services for the visually impaired. Call to discuss your service needs at 707-839-0588.
- Location and amenity information for every stop and station is available for users of Sendero Group's BrailleNote or VoiceNote GPS wayfinding devices.

### Bringing a Service Animal on the Bus

Service animals are welcome, but you may be asked to confirm that your animal is a service animal.

You are responsible for the care and supervision of your animal while on board. If you are planning on riding the bus with a service animal, please follow these guidelines:

- 1. Your animal must be on a leash or in a pet carrier, remain under your control and behave appropriately.
- 2. The animal must remain at your feet. The animal may not sit on a vehicle seat.
- 3. The animal must not be aggressive toward people or other animals.
- 4. You are responsible for any damage or soiling caused by the animal.

Advertise in this guide

Your



Let transit riders know you are are on the way. Your business or organization can purchase advertising in future editions of this guide.

> For more information, contact Humboldt Transit Authority. (707) 443-0826 info@hta.org





### RTS Mainline: Southbound

	2	Л	6	8	10*	12	14	16	18	20	22	24	26	28	30
Trinidad Park & Ride	2	4	6	0	10	6:52	14	10	10	9:12	22	24	20	28	11:34
6th Ave at Spring Ln, Westhaven						6:56				9:12					11:38
Scenic Dr. at Moonstone Beach Rd						6:59				9:10 9:19					11:41
Clam Beach Road						7:03				9:19					
						7:03				9:23					<u>11:45</u> 11:48
Central Ave at Grange Road		E.EO						7.56				10.01		11.00	
Arcata/Eureka Airport		5:59				7:09 7:13		7:56		9:29		10:01		11:23	
Central & Murray, McKinleyville		6:03 6:05			7:05*	7:13		8:00 8:02		9:33 9:35		10:05 10:07		11:25 11:27	
McKinleyville High School Railroad Drive & Central Ave		6:05			7:05	7:15		8:02		9:35					
						7:17						10:09		11:29	
McKinleyville Shopping Center		6:10			7:10*			8:08		9:40		10:12		11:32	
School Road, McKinleyville		6:12			7:12*	7:22		8:10		9:43		10:14		11:36	
Bella Vista Avenue		6:14			7:14*	7:24		8:12		9:44		10:16		11:38	
Valley West Blvd		6:19						8:17				10:22		11:42	
Valley East Blvd		6:22						8:20	o			10:25		11:45	
HSU Library Circle		6:28		7:10	7:21*	7:31	8:08	8:26	8:57	9:53			11:40		
14th & B Streets, Arcata		6:30		7:12	7:25*	7:33	8:10	8:28	8:59	9:55			11:42		
Arcata Transit Center		6:33		7:16	7:29*	7:37	8:14	8:33	9:03	9:59			11:46	-	
H & 6th, Arcata		6:35		7:18		7:39	8:16	8:35	9:05	10:01		10:39	11:48	11:59	
Manila Community Center		6:44						8:44							12:37
4th & U Streets, Eureka				7:29	7:42*	7:50	8:27			10:13			12:00		
Greyhound Station		6:52		7:30	7:43*	7:52	8:28	8:52	9:17	10:15			12:02		
4th & K Streets, Eureka		6:54		7:32	7:45*	7:54	8:30	8:54	9:19	10:16			12:04		
4th & H Streets, Eureka		6:57		7:33	7:46*	7:57	8:31	8:57	9:20	10:19			12:07		
4th & D Streets, Eureka		6:58		7:34	7:47*	7:58	8:32	8:58	9:21	10:20			12:08		
Broadway & Del Norte, Eureka		7:03		7:39	7:52*	8:03	8:37	9:03	9:26	10:25			12:13		
Bayshore Mall	6:05	7:08	7:20	7:44	7:57*	8:08	8:42	9:08	9:31		11:30		12:18		
Broadway St & McCullen Ave		7:10		7:46	7:59*	8:10	8:44	9:10	9:33	10:32		11:10	12:20	12:33	1:03
Spruce Point / Humboldt Hill						8:14				10:36			12:24		
King Salmon Avenue						8:16				10:38			12:26		
Fields Landing Dr & Central Ave		7:15				8:17		9:15		10:39		11:15	12:27	12:38	1:08
College of the Redwoods		7:20		7:54	8:07*	8:22	8:52	9:20	9:41	10:44	11:40	11:21	12:32	12:43	1:13
Scenic and Loleta Drive						8:33		9:31				11:32			1:24
Fernbridge Dr @ Rt 211						8:38		9:36				11:37			1:29
Plamer Creek Rd @ Palmer Blvd, Fortuna						8:41		9:39				11:40			1:32
11th & N Streets, Fortuna	6:25	7:35	7:40			8:45		9:43	9:56	10:59	11:55	11:44		12:58	1:36
Fortuna Blvd. & Smith Lane	6:28	7:38	7:43			8:48		9:46	9:59	11:02	11:58	11:47		1:01	1:39
Redwood Village Shopping Center, Fortuna	6:30	7:40	7:45					9:48			12:00				1:41
Redwood Memorial Hospital, Fortuna	6:31	7:41	7:46					9:49			12:01				1:42
Rohnerville Rd. & School St., Fortuna		7:45						9:53							1:46
Campton Heights Market, Fortuna		7:46						9:54							1:47
S. Fortuna Blvd (Kragen Auto Parts)		-				8:50			10:01	11:04		11:49		1:03	
Kenmar Rd (Fortuna Overlook)		7:50				8:53		9:58		11:07		11:52		1:06	1:51
Rigby Ave & Center Street, Rio Dell		8:02						10:08							2:03
Rigby Ave & Davis Street		8:04						10:09							2:05
Wildwood & Davis (Rio Dell City Hall)		8:05						10:10							2:06
Hoby's Market, Scotia		8:08						10:13							2:09
Weott offramp	7:01	0.00	8:16								12:31				
Myers Flat	7:07		8:22								12:37				
Miranda offramp	7:14		8:29								12:44				
Shop Smart, Redway	7:14		8:39								12:54				
Melville and Redwood Dr, Garberville	7:24		8:49								12.54				
	1.04		0.49								1.04				

\* Trip 10 is Monday - Thursday, and only when HSU is in session (Spring + Fall semseter)

PM times in bold.

### **RTS MAINLINE SOUTHBOUND WEEKDAY SCHEDULE CONTINUED ON NEXT PAGE**



### RTS Mainline: Southbound

Weekday	32	34	36	38	40	42	44	46	48	50	52	54	56	58	60
Trinidad Park & Ride	32	34	30	30	40	42	44	40	3:53	50	52	54	5:58	30	<u>8:12</u>
6th Ave at Spring Ln, Westhaven									3:57				6:02		8:16
Scenic Dr. at Moonstone Beach Rd									4:00				6:02		8:19
Clam Beach Road									4:00				6:05		8:23
									4:04				6:12		8:26
Central Ave at Grange Road		1.10			1.57			<b>9.55</b>				E.20		7:37	
Arcata/Eureka Airport		1:12 1:16			1:57 2:01			3:55 3:59	4:10 4:14			5:39 5:43	6:15 6:19	7:41	8:29 8:33
Central & Murray, McKinleyville		1:18			2:01			3:59 4:01	4:14			5:43 5:45	6:21	7:41	8:35
McKinleyville High School Railroad Drive & Central Ave														7:43	
		1:20			2:05			4:03	4:18			5:47	6:23		8:37
McKinleyville Shopping Center		1:23			2:08			4:06	4:21			5:50	6:26	7:48	8:40
School Road, McKinleyville		1:25			2:10			4:09	4:23			5:52	6:28	7:50	8:43
Bella Vista Avenue	10 50	1:27		0.04	2:12	0.50		4:12	4:25	<b>F</b> 0F		5:54	6:30	7:52	8:46
Valley West Blvd	12:58			2:04	2:17	2:56			4:30	5:05			6:35	7:57	8:51
Valley East Blvd	12:59			2:05	2:22	2:57			4:33	5:06			6:38	7:58	8:52
HSU Library Circle	1:05	1:34		2:11	2:28	3:03	4:07	4:18	4:39	5:13		6:01	6:44	8:04	8:58
14th & B Streets, Arcata	1:07	1:36		2:13	2:30	3:05	4:09	4:20	4:41	5:15		6:03	6:46	8:06	9:00
Arcata Transit Center	1:11	1:40		2:17	2:36	3:09	4:13	4:24	4:45	5:19		6:07	6:49	8:10	9:04
H & 6th, Arcata	1:13	1:42		2:19	2:38	3:11	4:15	4:26	4:47	5:21		6:09	6:51	8:12	9:06
Manila Community Center									4:56				7:00		
4th & U Streets, Eureka	1:24	1:52		2:29	2:49	3:21	4:25	4:36		5:33		6:19		8:22	
Greyhound Station	1:26	1:54		2:31	2:52	3:23	4:26	4:37	5:04	5:35		6:20	7:08	8:23	9:17
4th & K Streets, Eureka	1:28	1:56		2:33	2:54	3:25	4:28	4:39	5:06	5:37		6:21	7:10	8:25	9:19
4th & H Streets, Eureka	1:30	1:58		2:34	2:57	3:26	4:29	4:40	5:08	5:39		6:23	7:12	8:26	9:20
4th & D Streets, Eureka	1:31	1:59		2:35	2:58	3:27	4:30	4:41	5:09	5:40		6:24	7:13	8:27	9:21
Broadway & Del Norte, Eureka	1:36	2:04		2:40	3:03	3:32	4:35	4:46	5:15	5:45		6:29	7:18	8:32	9:26
Bayshore Mall	1:41	2:09	2:45	2:45	3:08	3:37	4:40	4:51	5:21	5:51	6:15	6:34	7:23	8:37	9:31
Broadway St & McCullen Ave	1:43	2:11		2:47	3:10	3:39	4:43	4:54	5:24	5:54		6:36	7:26	8:40	9:34
Spruce Point / Humboldt Hill		2:14						4:57	5:27			6:39		8:43	9:37
King Salmon Avenue		2:15						4:59	5:29			6:41		8:45	9:39
Fields Landing Dr & Central Ave	1:48	2:17			3:15	3:43	4:48	5:01	5:31	5:59		6:42	7:31	8:46	9:40
College of the Redwoods	1:53	2:22	2:55	2:55	3:20	3:48	4:53	5:06	5:36	6:04	6:25	6:47	7:36	8:51	9:45
Scenic and Loleta Drive					3:31				5:47			6:57			
Fernbridge Dr @ Rt 211					3:36				5:52			7:01			
Plamer Creek Rd @ Palmer Blvd, Fortuna									5:55			7:04			
11th & N Streets, Fortuna		2:38	3:10		3:43			5:23	5:59	6:19	6:40	7:08	7:51		9:57
Fortuna Blvd. & Smith Lane		2:41	3:13		3:46			5:26	6:02	6:22	6:43	7:11	7:54		10:00
Redwood Village Shopping Center, Fortuna			3:15		3:48				6:04		6:45				
Redwood Memorial Hospital, Fortuna			3:16		3:49				6:05		6:46				
Rohnerville Rd. & School St., Fortuna					3:53				6:09						
Campton Heights Market, Fortuna					3:54				6:10						
Kragen Auto Parts, Fortuna		2:42						5:28		6:24		7:13	7:56		10:0
Kenmar Rd (Fortuna Overlook)		2:45			3:58			5:31	6:15	6:27			7:59		10:0
Rigby Ave & Center Street, Rio Dell					4:10				6:27				8:11		
Rigby Ave & Davis Street					4:12				6:29				8:13		
Wildwood & Davis (Rio Dell City Hall)					4:13				6:30				8:14		
Hoby's Market, Scotia					4:16				6:33				8:17		
Weott offramp			3:46								7:16				
Myers Flat			3:52								7:22				
Miranda offramp			3:59								7:29				
Shop Smart, Redway			4:09								7:39				

### PM times in bold. CONTINUED FROM PREVIOUS PAGE



## RTS Mainline: Northbound

	1	3	5	7	9	11	13	15	17	19	21	23	25	27	29	31
Melville and Redwood Dr, Garberville	•	5	5	,	0	7:40	.0	.0	. /	9:05	<u> </u>	0	20		20	
Miranda offramp						7:52				9:17						
Myers Flat						7:58				9:23						
Weott offramp						8:04				9:29						
Hoby's Market, Scotia			6:27		7:20	0.0		8:25		0.20		10:27				
Wildwood & Davis (Rio Dell City Hall)			6:31		7:24			8:29				10:31				
Rigby Ave & Davis Street			6:33		7:26			8:31				10:33				
Rigby Ave & Center Street, Rio Dell			6:34		7:27			8:32				10:34				
Kenmar Road (Fortuna Overlook)	5:44	6:23	6:47		7:40			8:45	9:18		10:20		11:29	12:04		
School St. & Ronald Ave., Fortuna	5:47		6:52		7:45			8:50				10:52				
Rohnerville Rd. & School St., Fortuna	5:48		6:53		7:46			8:51				10:53				
Redwood Memorial Hospital, Fortuna	5:52	6:29	6:57		7:50	8:33		8:55	9:24	9:58	10:26		11:35	12:10		
Redwood Village Shopping Center, Fortuna	5:53	6:30	6:58		7:51	8:34		8:56	9:25	9:59	10:27	10:58				
Fortuna Blvd. & Smith Lane	5:55	6:32	7:00		7:53	8:36		8:58	9:27	10:01	10:29	11:00	11:38	12:13		
11th & N Streets, Fortuna	5:57	6:35	7:03		7:56	8:39		9:01	9:30	10:04	10:32	11:03	11:41	12:16		
Plamer Creek Rd @ Palmer Blvd	6:01				8:00				9:34					12:20		
Fernbridge Dr @ Rt 211	6:04				8:03				9:37					12:23		
Scenic and Loleta Drive	6:09				8:08				9:42					12:28		
College of the Redwoods	6:19	6:50	7:20	8:06	8:19	8:54	9:02	9:18	9:53	10:19	10:47	11:20	11:58	12:39	1:06	1:37
Fields Landing offramp	6:23	6:54	7:24	8:10	8:24		9:06	9:22	9:57		10:51		12:02	12:43	1:10	
King Salmon Avenue	6:24		7:25					9:23			10:52					
Spruce Point / Humboldt Hill	6:26		7:27					9:25			10:54					
Broadway St & McCullen Ave	6:30	6:59	7:31	8:15	8:30		9:11	9:30	10:02		10:59	11:28	12:07	12:48	1:15	1:45
Bayshore Mall	6:34	7:02	7:35	8:19	8:34	9:06	9:15	9:34	10:06	10:31	11:03	11:34	12:11	12:53	1:19	1:50
Broadway & Del Norte, Eureka	6:38	7:07	7:40	8:24	8:39		9:20	9:40	10:11		11:08	11:40	12:16	12:58	1:24	1:55
5th & D Streets, Eureka	6:42	7:12	7:45	8:29	8:44		9:25	9:45	10:16		11:13	11:45	12:21	1:04	1:29	2:00
5th & H Streets, Eureka	6:43	7:13	7:46	8:30	8:45		9:26	9:46	10:17		11:14	11:46	12:22	1:05	1:30	2:01
5th & K Streets, Eureka	6:44	7:14	7:47	8:31	8:46		9:27	9:47	10:18		11:15	11:47	12:23	1:06	1:31	2:02
5th & O Streets, Eureka	6:45	7:15	7:49	8:32	8:47		9:28	9:48	10:19		11:16	11:48	12:24	1:07	1:32	2:03
5th & U Streets, Eureka	6:46	7:17		8:34	8:49		9:30	9:50	10:21		11:18		12:26	1:09	1:34	2:04
Manila Community Center			7:57									11:57				
G & 5th, Arcata	6:55	7:27	8:06	8:44	8:59		9:40	10:00					12:36		1:44	2:14
Arcata Transit Center	6:57	7:29	8:09	8:46	9:01		9:42	10:02	10:33		11:30		12:38		1:46	2:16
14th & B Streets, Arcata	7:00	7:32	8:11	8:48	9:04		9:45		10:36		11:33		12:41		1:49	2:20
HSU Library Circle	7:02	7:34	8:13	8:51	9:07		9:47	10:07	10:40		11:35		12:42	1:26	1:51	2:22
Valley West Blvd			8:19					10:13					12:49		1:57	2:28
Valley East Blvd			8:21					10:16				12:22				
Bella Vista Avenue			8:25		9:13				10:47			12:26		1:33		
School Road, McKinleyville			8:27		9:15				10:49			12:28		1:35		
McKinleyville Shopping Center			8:29		9:17				10:51			12:30		1:37		
Railroad Drive & Central Ave			8:32		9:20				10:53			12:33		1:40		
McKinleyville High School		7:42	8:34		9:22				10:55			12:35		1:42		
Central & Murray, McKinleyville		7:44	8:36		9:24				10:57			12:37		1:44		
Arcata/Eureka Airport		7:48	8:40		9:28			10:35	11:01			12:41		1:48		
Central Ave at Grange Road			8:43					10:38								
Clam Beach Road			8:44					10:40								
Westhave offramp at Sea Drift Lane			8:49					10:44								
6th Ave at Spring Ln, Westhaven			8:51					10:46								
Trinidad Park & Ride			8:55					10:50								

PM times in bold.

### **RTS MAINLINE NORTHBOUND WEEKDAY SCHEDULE CONTINUED ON NEXT PAGE**



### RTS Mainline: Northbound

	33	35	37	39	41	43	45	47	49	51	53	55	57	61	59	63
Melville and Redwood Dr, Garberville	00	00	1:15	00	••	10	10		10	4:40	00	5:40	07	01	8:00	
Miranda offramp			1:27							4:52		5:52			8:12	
Myers Flat			1:33							4:58		5:58			8:18	
Weott offramp			1:39							5:04		6:04			8:24	
Hoby's Market, Scotia					2:24				4:36				6:48		•	8:57
Wildwood & Davis (Rio Dell City Hall)					2:28				4:40				6:51			9:01
Rigby Ave & Davis Street					2:30				4:42				6:53			9:03
Rigby Ave & Center Street, Rio Dell					2:31				4:43				6:54			9:04
Kenmar Road (Fortuna Overlook)	1:18				2:44		3:46		4:56		5:46		7:06			9:16
School St. & Ronald Ave., Fortuna					2:49		0110		5:01		0110		7:11			9:21
Rohnerville Rd. & School St., Fortuna					2:50				5:02				7:12			9:22
Redwood Memorial Hospital, Fortuna	1:24		2:08		2:54		3:52		5:06	5:33	5:52	6:33	7:16		8:53	9:26
Redwood Village Shopping Center, Fortuna	1:25		2:09		2:55		3:53		5:07	5:34	5:53	6:34	7:17		8:54	9:27
Fortuna Blvd. & Smith Lane	1:27		2:11		2:57		3:55		5:09	5:36	5:55	6:36	7:19		8:56	9:29
11th & N Streets, Fortuna	1:30		2:14		3:01		3:58		5:12	5:39	5:58	6:39	7:22		8:59	9:32
Plamer Creek Rd @ Palmer Blvd	1.00		2.14		0.01		4:02		0.12	0.00	6:02	0.00	1.22		0.00	0.02
Fernbridge Dr @ Rt 211							4:05				6:05					
Scenic and Loleta Drive							4:10				6:10					
College of the Redwoods	1:47	2:15	2:29	3:10	3:19	3:58	4:22	5:13	5:29	5:54	6:21	6:54	7:36	9:07	9:14	9:50
Fields Landing offramp	1:51	2:19	2.20	0.10	3:23	4:02	4:26	5:17	5:33	0.04	6:25	0.04	7:40	9:11	0.14	9:54
King Salmon Avenue	1:52	2.15			3:24	4.02	4.20	5.17	5:34		0.20		7:41	9:12		9:55
Spruce Point / Humboldt Hill	1:54				3:24				5:36				7:43	9:12		9:57
Broadway St & McCullen Ave	1:54	2:24		3:18	3:30	4:07	4:31	5:22	5:41		6:30		7:47	9:14		10:01
Bayshore Mall	2:02	2:24	2:41	3:22	3:35	4:11	4:36	5:26	5:45	6:06	6:34	7:06	7:50	9:21	9:26	10:04
Broadway & Del Norte, Eureka	2:02	2:33	2.71	3:27	3:40	4:16	4:41	5:31	5:50	0.00	6:39	7.00	7:54	9:26	5.20	10:08
5th & D Streets, Eureka	2:12	2:38		3:32	3:45	4:21	4:46	5:36	5:55		6:44		7:57	9:30		10:11
5th & H Streets, Eureka	2:12	2:39		3:33	3:46	4:22	4:47	5:37	5:56		6:45		7:58	9:31		10:12
5th & K Streets, Eureka	2:13	2:35		3:34	3:47	4:23	4:48	5:38	5:57		6:46		7:59	9:32		10:12
5th & O Streets, Eureka	2:15	2:40		3:35	3:48	4:24	4:49	5:39	5:58		6:47		8:00	9:33		10:14
5th & U Streets, Eureka	2:13	2:43		3:35	5.40	4:24	4:51	5:35 5:41	5.50		6:49		0.00	9:35 9:35		10:16
Manila Community Center	2.10	2.45		5.57	3:57	4.20	4.51	5.41	6:08		0.45		8:09	9.00		10.10
G & 5th, Arcata	2:28	2:53		3:47	4:07	4:36	5:01	5:51	6:19		6:58		8:18	9:45		10:26
Arcata Transit Center	2:30	2:55		3:48	4:11	4:38	5:04	5:54	6:21		7:00		8:20	9:45		10:20
14th & B Streets, Arcata	2:30	2:58		3:50	4:14	4:30	5:04 5:07	5:57	6:24		7:00		8:23	9:47 9:50		10:20
HSU Library Circle	2:35	2:58		3:53	4:14	4:43	5:07	5:59	6:24 6:27		7:05		8:25	9:50 9:52		10:33
Valley West Blvd	2:33	5.00		5.55	4:24	4:49	5.05	5.55	6:33		7.05		8:31			10:39
Valley East Blvd	2:41				4:24	4.43			6:36				8:32	9:58		10:30
Bella Vista Avenue	2:44	3:07			4:20		5:16		6:40		7:12			10:03		10:40
School Road, McKinleyville														10:05		
	2:50	3:09			4:33		5:17		6:42		7:14					10:46
McKinleyville Shopping Center	2:52	3:11			4:35		5:19		6:44		7:16		8:40			10:48
Railroad Drive & Central Ave	2:55	3:14			4:38		5:21		6:47		7:19		8:43	10:08 10:10		10:49
McKinleyville High School	2:57	3:16			4:40		5:22		6:49		7:21			10:10		10:51
Central & Murray, McKinleyville	2:59	3:18			4:42		5:24		6:51		7:23		8:47			
Arcata/Eureka Airport	3:03	3:22			4:46		5:29		6:55		7:27		8:51			
Central Ave at Grange Road	3:06				4:49				6:58							
Clam Beach Road	3:08				4:51				7:00							
Westhave offramp at Sea Drift Lane	3:12				4:55				7:04							
6th Ave at Spring Ln, Westhaven Trinidad Park & Ride	<u>3:14</u> 3:18				4:57 5:01				7:06 7:10							

PM times in bold.

### **CONTINUED FROM PREVIOUS PAGE**



### **RTS Mainline: Southbound**

### Saturday

	2	4	6	8	10	12	14	16	18	20	22
Trinidad Park & Ride	8:30		11:11			2:04				5:06	
6th Ave at Spring Ln, Westhaven	8:34		11:15			2:08				5:10	
Scenic Dr. at Moonstone Beach Rd	8:37		11:18			2:11				5:13	
Clam Beach Road	8:41		11:22			2:15				5:17	
Central Ave at Grange Road	8:44		11:25			2:18				5:20	
Arcata/Eureka Airport	8:47		11:28			2:21				5:23	
Central & Murray, McKinleyville	8:51		11:32			2:25				5:27	
McKinleyville High School	8:53		11:34			2:27				5:29	
Railroad Drive & Central Ave	8:55		11:36			2:29				5:31	
McKinleyville Shopping Center	8:58		11:39			2:32				5:34	
School Road, McKinleyville	9:00		11:41			2:34				5:36	
Bella Vista Avenue	9:02		11:43			2:36				5:38	
Valley West Blvd	9:09	10:17		12:25	2:08		3:49	4:40	5:28	5:31	6:21
HSU Library Circle	9:11	10:24	11:50	12:32	2:15	2:43	3:56	4:47	5:35	5:45	6:28
14th & B Streets, Arcata	9:12	10:26	11:52	12:34	2:17	2:45	3:58	4:49	5:37	5:47	6:30
Arcata Transit Center	9:15	10:29	11:56	12:37	2:20	2:49	4:01	4:52	5:40	5:51	6:33
H & 6th, Arcata	9:18	10:32	11:59	12:40	2:23	2:52	4:04	4:55	5:43	5:54	6:36
Manila Community Center	9:27		12:08			3:01				6:03	
4th & U Streets, Eureka		10:42		12:50	2:33		4:14	5:05	5:53		6:46
Greyhound Station	9:35	10:44	12:16	12:52	2:35	3:09	4:16	5:07	5:55	6:11	6:48
4th & K Streets, Eureka	9:38	10:46	12:19	12:54	2:37	3:12	4:18	5:09	5:57	6:14	6:50
4th & H Streets, Eureka	9:40	10:47	12:21	12:55	2:38	3:14	4:19	5:10	5:58	6:16	6:51
4th & D Streets, Eureka	9:41	10:48	12:22	12:56	2:39	3:15	4:20	5:11	5:59	6:17	6:52
Broadway & Del Norte, Eureka	9:46	10:53	12:27	1:01	2:44	3:20	4:25	5:16	6:04	6:22	6:57
Bayshore Mall	9:51	10:58	12:32	1:06	2:49	3:25	4:30	5:21	6:09	6:27	7:02
Broadway St & McCullen Ave	9:53	11:00	12:34			3:27			6:11	6:29	7:04
Spruce Point / Humboldt Hill	9:57		12:38			3:31				6:33	
King Salmon Avenue	9:59		12:40			3:33				6:35	
Fields Landing Dr & Central Ave	10:01		12:42			3:35				6:37	
College of the Redwoods		11:08							6:19		7:12
Scenic and Loleta Drive	10:13		12:54			3:47				6:49	
Fernbridge Dr @ Rt 211	10:18		12:59			3:52				6:54	
Plamer Creek Rd @ Palmer Blvd, Fortuna	10:21		1:02			3:55				6:57	
11th & N Streets, Fortuna	10:25		1:06			3:59				7:01	
Fortuna Blvd. & Smith Lane	10:28		1:09			4:02				7:04	
Redwood Village Shopping Center, Fortuna	10:30		1:11			4:04				7:06	
Redwood Memorial Hospital, Fortuna	10:31		1:12			4:05				7:07	
Rohnerville Rd. & School St., Fortuna	10:35		1:16			4:09				7:11	
Campton Heights Market, Fortuna	10:36		1:17			4:10				7:12	
Kenmar Rd (Fortuna Overlook)	10:40		1:21			4:14				7:16	
Rigby Ave & Center Street, Rio Dell	10:52		1:33			4:26				7:28	
Rigby Ave & Davis Street	10:54		1:35			4:28				7:30	
Wildwood & Davis (Rio Dell City Hall)	10:55		1:36			4:29				7:31	
Hoby's Market, Scotia	10:58		1:39			4:32				7:34	

PM times in bold.



### **RTS Mainline: Northbound**

Saturday

	1	3	5	7	9	11	13	15	17	19	21	23
Hoby's Market, Scotia		8:30		11:13			2:30				4:42	
Wildwood & Davis (Rio Dell City Hall)		8:34		11:17			2:34				4:46	
Rigby Ave & Davis Street		8:36		11:19			2:36				4:48	
Rigby Ave & Center Street, Rio Dell		8:37		11:20			2:37				4:49	
Kenmar Road (Fortuna Overlook)		8:50		11:33			2:50				5:00	
School St. & Ronald Ave., Fortuna		8:55		11:38			2:55				5:05	
Rohnerville Rd. & School St., Fortuna		8:56		11:39			2:56				5:06	
Redwood Memorial Hospital, Fortuna		9:00		11:43			3:00				5:10	
Redwood Village Shopping Center, Fortuna		9:01		11:44			3:01				5:11	
Fortuna Blvd. & Smith Lane		9:03		11:46			3:03				5:13	
11th & N Streets, Fortuna		9:06		11:49			3:06				5:16	
Plamer Creek Rd @ Palmer Blvd		9:10		11:53			3:10				5:20	
Fernbridge Dr @ Rt 211		9:13		11:56			3:13				5:23	
Scenic and Loleta Drive		9:18		12:01			3:18				5:28	
College of the Redwoods	9:15		11:18									7:24
Fields Landing offramp	9:19	9:30	11:22	12:13			3:30				5:40	7:28
King Salmon Avenue		9:31		12:14			3:31				5:41	
Spruce Point / Humboldt Hill		9:33		12:16			3:33				5:43	
Broadway St & McCullen Ave	9:24	9:38	11:27	12:21			3:38				5:48	7:33
Bayshore Mall	9:27	9:42	11:30	12:25	1:16	2:59	3:42	3:50	4:40	5:31	5:52	7:35
Broadway & Del Norte, Eureka	9:32	9:47	11:35	12:30	1:21	3:04	3:47	3:55	4:45	5:36	5:57	7:40
5th & D Streets, Eureka	9:37	9:52	11:40	12:35	1:26	3:09	3:52	4:00	4:50	5:41	6:02	7:45
5th & H Streets, Eureka	9:38	9:53	11:41	12:36	1:27	3:10	3:53	4:01	4:51	5:42	6:03	7:46
5th & K Streets, Eureka	9:39	9:54	11:42	12:37	1:28	3:11	3:54	4:02	4:52	5:43	6:04	7:47
5th & O Streets, Eureka	9:41	9:56	11:44	12:39	1:30	3:13	3:56	4:04	4:54	5:45	6:06	7:49
5th & U Streets, Eureka	9:43		11:46		1:32	3:15		4:06	4:56	5:47		7:51
Manila Community Center		10:04		12:47			4:04				6:14	
G & 5th, Arcata	9:53	10:13	11:56	12:56	1:42	3:25	4:13	4:16	5:06	5:57	6:23	8:01
Arcata Transit Center	9:56	10:15	11:59	12:58	1:45	3:28	4:15	4:18	5:09	6:00	6:25	8:04
14th & B Streets, Arcata	9:59	10:18	12:02	1:01	1:48	3:31	4:18	4:22	5:12	6:03	6:28	8:07
HSU Library Circle	10:01	10:20	12:04	1:03	1:50	3:33	4:20	4:24	5:14	6:05	6:30	8:09
Valley West Blvd	10:07		12:10		1:56	3:39		4:30	5:20	6:11		
Bella Vista Avenue		10:25		1:08			4:25				6:35	8:14
School Road, McKinleyville		10:27		1:10			4:27				6:37	8:16
McKinleyville Shopping Center		10:29		1:12			4:29				6:39	8:18
Railroad Drive & Central Ave		10:31		1:14			4:31				6:41	8:21
McKinleyville High School		10:34		1:17			4:34				6:44	8:23
Central & Murray, McKinleyville		10:36		1:19			4:36				6:46	
Arcata/Eureka Airport		10:40		1:23			4:40				6:50	
Central Ave at Grange Road		10:43		1:26			4:43				6:53	
Clam Beach Road		10:44		1:27			4:44				6:54	
Westhave offramp at Sea Drift Lane		10:47		1:30			4:47				6:57	
6th Ave at Spring Ln, Westhaven		10:49		1:32			4:49				6:59	
Trinidad Park & Ride		10:53		1:36			4:53				7:03	

PM times in bold.

## RTS Extension: To Arcata

Weekday				
	1	3	5	7
Willow Creek	6:30	9:40	4:40	6:45
Valley West	7:20	10:30		7:35
Arcata Transit Center	7:30	10:35	5:30	7:40

RTS Extension: To Willow Creek Weekday											
	2	4	6								
McKinleyville High		3:22									
H & 16th (Arcata High)		3:32									
Arcata Transit Center	8:25	3:40	5:40								
Valley West	8:30		5:45								
Willow Creek	9:25	4:30	6:35								

Redwood Transit System Willow Creek Extension service operates Monday - Friday. Phone Humboldt Transit Authority, at 707-443-0826, for more information.

## Klamath-Trinity Non-emergency Transportation

	AM-1	PM-2	PM-1
Willow Creek	7:00	12:35	6:25
Larson's Trailer Park		12:50	
Ray's Food Place	8:00		6:55
Weitchpec	8:25		7:20
Norton Field	call night before		
Ray's Food Place (arrive)	8:25	12:55	7:45
Ray's Food Place (depart)	9:00	1:10	7:50
Willow Creek	9:20	1:30	8:10

AM-1 schedule connects with RTS Extension service in Willow Creek. KT-NET will make a return trip to Hoopa or Weitchpec for passengers arriving on the RTS Extension service.

PM-1 schedule connects with coast-bound RTS Extension service in Willow Creek

**Redwood Transit System (RTS)** 

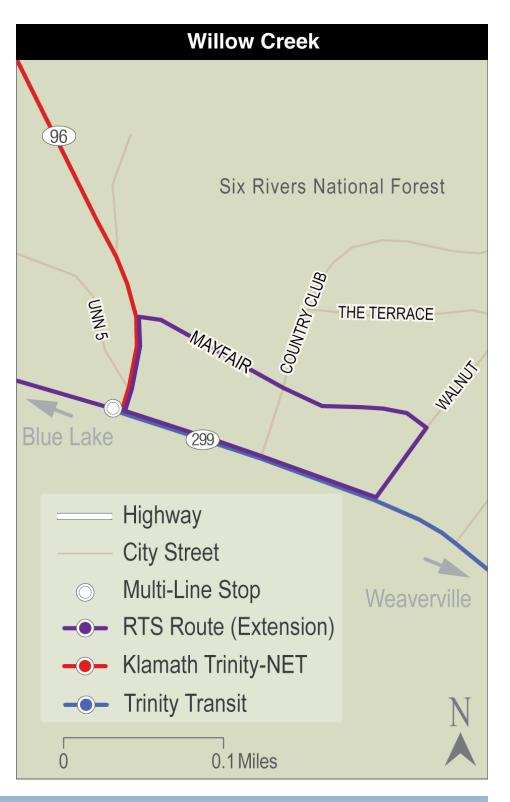
Weekday service to/from Willow Creek

KT-NET can be reached at (530) 629-1192.

on RTS Extension.

707-443-0826

www.redwoodtransit.org



#### **Connecting services in Willow Creek**

### Trinity Transit

Monday, Wednesday, and Friday service between Willow Creek, Weaverville, and Redding.

www.trinitytransportation.org 530-623-LIFT (5438)

### Klamath-Trinity Nonemergency Transportation

Weekday service between Willow Creek, Weitchpec, and Hoopa.

530-629-1192

#### **Connecting services in Redding, CA**

Service to Redding is available from Willow Creek via Trinity Transit (above).

### **Redding Area Bus Authority**

Mon-Sat service in the Redding area.

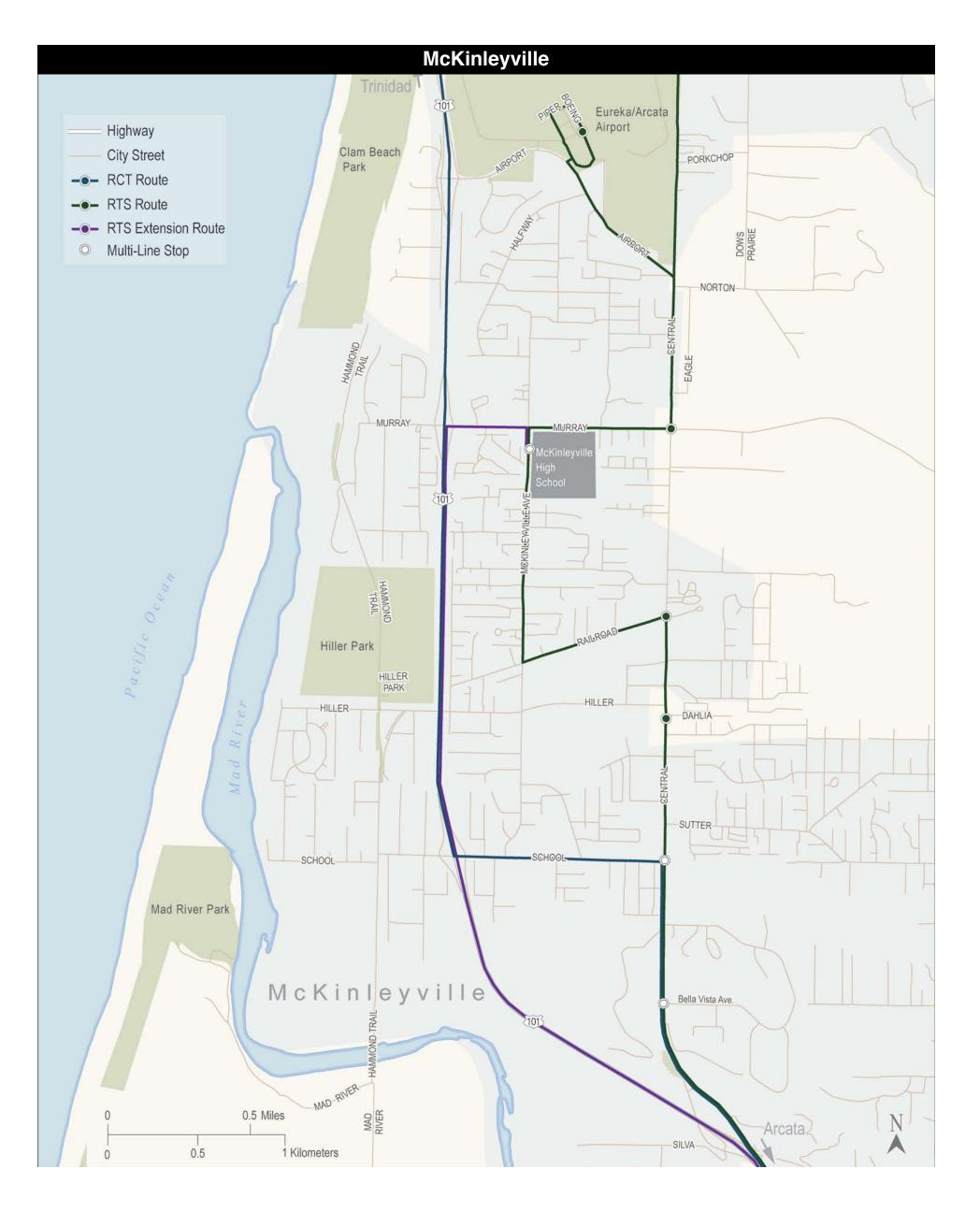
www.rabaride.com 530-241-2877

#### Amtrak

Coast Starlight route with service to major destinations in California, Oregon, and Washington. www.amtrak.com 800-USA-RAIL

#### Greyhound

Daily service to/from Redding, Portland, Sacramento, and other locations in the Greyhound network. www.greyhound.com 800-231-2222





## Arcata & Mad River Transit Service



Weekday services: Gold, Red Saturday services: Orange General fare: \$1.40

#### **Red Route** Weekday service Transit Center :05 G at 10th :06 11th at H :07 11th at K :08 11th at Q :09 **Greenview Market** :10 Zehndner & S :11 Zehndner & Q :12 11th & Q :13 11th and K :14 H St / 11th St :15 H & 9th (Plaza) :16 H & 6th :17 Uniontown Shopping Center :18 City Hall 7th & F Streets :19 Transit Center :20 G at 10th :21 G at 12th :22 6 at 14th :23 6 at 16th :24 HSU Library Circle :25 L.K. Wood Blvd. :27 HSU Library Circle :34 14th & B Streets :36 14th & Union :37 Union at 11th :38 Union at Seventh :39 Parkway Apartments :42 Sunnybrae Prof. Bldg. :44 Sunny Brae Centre :45 **Beverly & Buttermilk** :46 Chester & Beverly :47 **Crescent Way** :48 Union Street Charter School :49 14th & Union :50 14th & B :51 HSU Library Circle :53 14th & B :55 **Transit Center** :57

Gold Route		
Weekday service		
Transit Center	:05	
G at 10th	:06	
G at 12th	:07	
<u>G at 14th</u>	:08	
G at 16th	:09	
G at 18th	:10	
HSU Library Circle	:11	
L.K. Wood Blvd	:12	
Sunset & Baldwin	:17	
Sunset at Eastern		
Alliance & Foster Ave		
Alliance & Stromberg	:22	
Alliance at Hilfiker Dr	:23	
Alliance at Spear Ave	:24	
Mad River Hospital	:26	
Lazy J. Tr. Ranch	:27	
McDonalds (Valleywest)	:31	
Valleywest Blvd. (south corner)		
Valleyeast	:32	
Boyd Road & Giuntoli	:35	
Renner Station	:37	
West End & Spear Ave	:38	
Spear & Alliance	:39	
Alliance & 27th	:41	
Alliance at Stromberg	:42	
Alliance & Foster Ave	:43	
Sunset at Baldwin	47	
HSU Library Circle	:47	
H & 18th	:49	
H & 16th	:50	
H & 14th	:51	
H & 11th	:52	
H & 9th (Plaza)	:53	
H & 6th	:54	
	:55	
City Hall	:56	
Transit Center	:57	

Orange Route	
Saturday service	
Transit Center	:05
Parkway Apartments	:07
Sunny Brae Centre	:09
Chester Ave & Beverly Drive	:11
Crescent Way	:12
Greenview Market	:18
Zehndner & S	:19
Zehndner at Q	:20
11th & Q	:21
11th & K	:22
H St / 11th St	:23
H & 9th (Plaza)	:24
H & 6th	:25
Uniontown Shopping Center	:26
City Hall 7th & F Streets	:27
Transit Center	:28
G at 10th	:29
G at 12th	:30
G at 14th	:31
G at 16th	:32
G at 18th	:33
HSU Library Circle	:34
CourtYard Apt	:37
McDonalds (Valleywest)	:38
Valleywest Blvd. (south corner)	:39
Valleyeast	:40
Lazy J. Tr. Ranch	:41
Janes & Edith: Mad River Hospital	:42
Spear Ave at Alliance Road	:44
Alliance & Hilfiker Dr	:45
Alliance at Stromberg	:46
Alliance & Foster Ave	:47
Sunset Avenue & Baldwin St	.E 4
HSU Library Circle	:54
14th & B Streets	:56
Transit Center	:58

The Red Route runs hourly from 7:05a to 9:57p on weekdays.

**Redwood Transit System (RTS)** 

Mon-Sat service to points throughout

Humboldt County. Weekday service

to/from Willow Creek on RTS

www.redwoodtransit.org

Extension.

707-443-0826

The Gold Route runs hourly from 7:05a to 9:57p on weekdays.

The Orange Route runs hourly from 7:05a to 6:58p on Saturdays.

### **Connecting services at Arcata Transit Center**

### **Redwood Coast Transit (RTC)**

Mon-Fri twice-daily round-trips between Arcata and Crescent City.

www.redwoodcoasttransit.org 707-464-9314

#### Amtrak

Daily service to/from Martinez. Northern-most Humboldt stop is the Arcata Airport.

www.amtrak.com 800-USA-RAIL

#### Greyhound

Daily service to/from Arcata connecting to the San Francisco Bay Area.

www.greyhound.com 800-231-2222

#### Humboldt County Transportation Services Guide



Blue Lake Rancheria Transit					
Weekday	To Arcata				
Blue Lake Rancheria	:05				
Rancheria Road	:06				
Chartin & Broderick	:07				
Blue Lake Fire Dept.	:08				
Blue Lake Post Office	:09				
Railroad & First Street	:10				
Railroad and Raymar	:11				
J Street & B.Lake Blvd.	:12				
B. Lake Blvd. & 76 Stn.	:13				
Glendale	call for pickup				
Arcata, 16th & H Street	:23				
Arcata, Transit Center	:28				

Blue Lake Rancheria Transit				
Weekday	To Blue Lake			
Arcata Transit Center	:32			
HSU Library Circle	:35			
Mad River Hospital	call for pickup			
Erickson Court	call for pickup			
Vly West & Guintoli Ln.	:40			
Blue Lake Rancheria	:05			

Blue Lake Rancheria Transit Systems operates service Mon-Friday, 7:05 A.M. to 10:05 A.M. and 1:05 P.M. to 5:40 P.M.

Phone (707) 668-5101x1033 for call-in stops or more information.

## How is transportation planned in Humboldt County?



Regional transportation planning in Humboldt County is led by the Humboldt County Association of Governments. Individual municipalities and transit agencies also engage in their own transportation planning efforts.

You can learn more about current planning efforts at *www.hcaog.net.* 

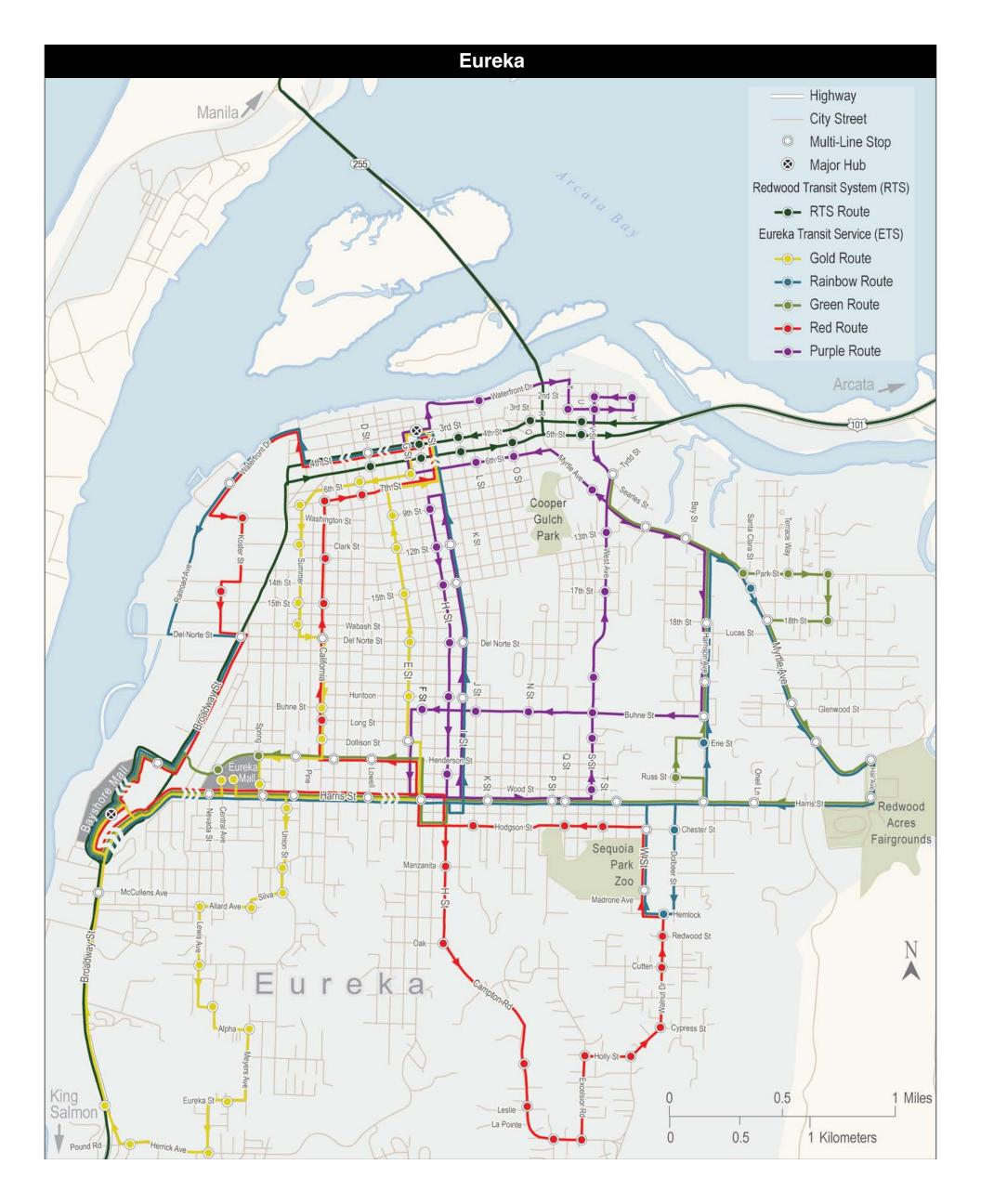
Among the regional planning efforts you may find information on are:

### **Regional Transportation Plan**

Humboldt County Coordinated Public Transit Human Services Transportation Plan

Humboldt's Proposed Regional Housing Needs Allocation Plan

Regional Pedestrian Needs Assessment



## Eureka Transit Service



Weekday services: Purple, Gold, Red, Green Saturday services: Purple, Gold, Rainbow General fare: \$1.40 map is on previous page

### Purple Route

таріс поис	
H & 3rd	:59
Waterfront & L	:00
3rd & T	:03
3rd & V	:04
2nd & Y	:04
2nd & V	:05
Tydd near West	:09
Myrtle & Sunny	:11
Myrtle & Dean	:12
Harrison & 18th	:13
General Hospital Campus	:15
Buhne & Harrison	:16
Buhne & S	:17
Buhne & N	:18
Buhne & J	:19
Buhne & F	:20
E & Dollison	:21
F & Harris (arrives)	:24
F & Harris (departs)	:32
I & Huntoon	:33
I & Del Norte	:34
I & 15th	:35
I & 12th	:35
H & 9th	:37
H & 12th	:37
H & 15th	:38
H & Del Norte	:38
H & Huntoon	:39
H & Russ	:39
F & Harris	:44
Harris & K	:44
Harris & Q	:45
S & Wood	:46
S & Carson	:46
S & Huntoon	:47
West & 17th	:48
West & 13th	:48
Myrtle & Tydd	:49
6th & O	:51
6th & L	:52
H & 3rd	:59
	.00

Weekdays, Purple Route begins
service at H & 9th @ 6:39 A.M.
and ends service at H & 3rd @
7:00 P.M. Saturdays, Purple
Route begins service at H & 3rd
at 10 A.M. and ends at H & 3rd
@ 5:00 P.M.

Gold Route				
H & 3rd	:00			
6th & G	:02			
6th & C	:03			
Summer & 7th	:04			
Summer & Clark	:05			
Summer & 15th	:06			
Summer & Wabash	:07			
California & Del Norte	:08			
California & Buhne	:09			
California & Dollison	:09			
Henderson & Summer	:10			
Spring & Harris	:12			
Union & West Everding	:13			
Union & Highland	:13			
Union & Silva	:14			
Spring near Allard	:15			
Little Fairfield & Allard	:15			
Little Fairfield & Sea	:16			
Bingen & Lewis	:16			
Alpha & Myers	:19			
Eureka & Leonard	:20			
Vance & Herrick	:21			
Herrick & Elk River Rd.	:22			
K Mart	:24			
Broadway St & McCullen Ave	:26			
Bayshore Mall	:31			
Eureka Mall	:35			
Central near W Henderson	:36			
Harris & Elizabeth	:37			
Harris & Summer	:38			
Harris & Lowell	:38			
F & Harris (arrives)	:40			
F & Harris (departs)	:48			
E & Dollison	:49			
E & Huntoon	:50			
E & Del Norte	:51			
E & 15th	:52			
E & Clark	:53			
E & 9th	:53			
H & 3rd	:59			

Gold Route begins service on weekdays at Adult Ed School @ 6:15 a.m. and ends service @ 7:00 p.m. at H & 3rd. The Gold Route also operates on Saturday, beginning at H & 3rd at 10am and running until 5pm.

Red Route	
H & 3rd	:00
4th & D Streets	:01
Waterfront & Marina	:02
Koster & Washington	:04
Short near W 15th	:05
Broadway & Del Norte	:06
Bayshore Way	:08
Bayshore Mall	:14
Harris & Nevada	:16
Harris & Elizabeth	:16
Harris & Summer	:17
Harris & Lowell	:17
F & Harris (arrives)	:18
F & Harris (departs)	:27
H & Manzanita	:28
H & Oak	:29
Moose Lodge on Campton	:31
Campton & Leslie	:31
Campton & Herron	:32
Excelsior & Campton	:32
Excelsior & Holly	:33
Holly & Walnut	:33
Walnut & Cypress	:34
Walnut & Fern	:35
Walnut & Redwood	:35
Sequoia Park on W	:36
W & Chester	:36
Hodgson & T	:37
Hodgson & Q	:38
Hodgson & J	:39
F & Harris	:45
Henderson & Lowell	:46
Henderson & A	:47
California & Long	:48
California & Del Norte	:49
California & 15th	:50
California & Simpson	:51
California & 7th	:52
7th & C	:52
H & 3rd	:59

The Red Route runs on weekdays only, beginning service at H & Manzanita @ 6:28 a.m. and ends service @7:00 p.m. at H & 3rd.

## Eureka Transit Service



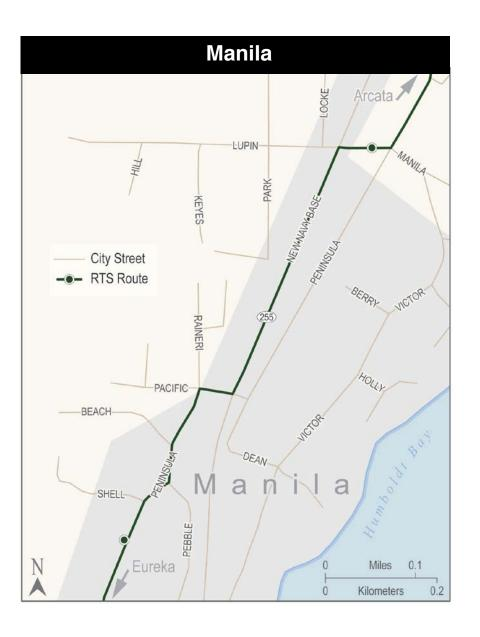
Weekday services: Purple, Gold, Red, Green Saturday services: Purple, Gold, Rainbow General fare: \$1.40 map is on page 18

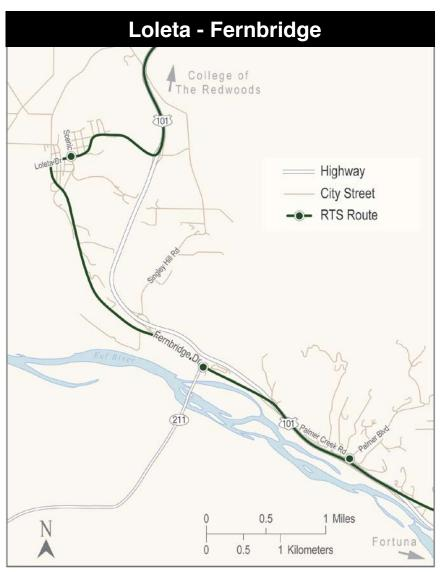
#### **Green Route** Buhne & Harrison :01 Harrison & 18th :02 Tydd near West :09 Myrtle & Sunny :10 Myrtle & Dean :11 Park & Myrtle :12 Park near Vernon :13 Park & Nedra :14 Nedra & 18th :14 18th & Myrtle :15 Myrtle & Glenwood :16 Myrtle & Hubbard :16 Myrtle & Hall :17 Hall & Viale :18 Harris & Granada :19 Harris & U :20 Harris & P :21 Harris & K :22 F & Harris :26 F & Harris (departs) :28 :29 Henderson & Lowell Henderson & A :30 Henderson & Summer :30 Henderson & Spring :31 Henderson & Central :31 **Bayshore Way** :34 **Bayshore Mall** :37 Harris & Nevada :39 Harris & Elizabeth :40 Harris & Summer :41 Harris & Lowell :41 F & Harris (arrives) :44 F & Harris (departs) :52 Harris & K :52 Harris & Q :53 Harris & U :54 Harrison & Harris :56 St. Joseph's Hospital :58 General Hospital Campus :59

Rainbow Route			
H & 3rd	:00		
4th & D Streets	:02		
Waterfront & Marina	:03		
Broadway & Del Norte	:06		
Bayshore Way	:08		
Bayshore Mall	:14		
Harris & Nevada	:18		
Harris & Elizabeth	:19		
Harris & Summer	:20		
Harris & Lowell	:21		
F & Harris	:22		
Harris & K	:23		
Harris & Q	:24		
Harris & U	:25		
Dolbeer & Chester	:26		
Hemlock & Walnut	:27		
Sequoia Park on W	:28		
W & Chester	:29		
Harrison & Harris			
Harrison & Erie	:31		
General Hospital Campus	:33		
Harrison & 18th	:34		
Myrtle near Vernon	:35		
18th & Myrtle	:37		
Myrtle & Hubbard	:37		
Myrtle & Hall	:38		
Hall & Viale	:39		
Harris & Granada	:40		
Harris & U	:41		
Harris & P	:42		
Harris & K	:43		
F & Harris (arrives)	:44		
F & Harris (departs)	:52		
I & Huntoon	:54		
I & Del Norte	:55		
I & 15th	:56		
I & 12th	:56		
H & 3rd	:59		

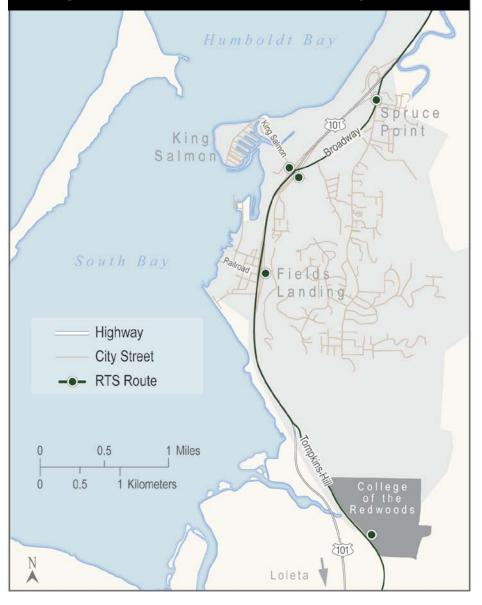
Eureka Tra	insit landmarks
For location	Use bus stop:
Adorni Center	Waterfront & L
	served by Purple Route
Adult Education School	Walnut & Cypress
	Red
Burre Center	Myrtle & Tydd
	Purple
Costco	Short near W. 15th
	Red
Eureka Zoo	W near Chester
	Red, Rainbow
Dept. of Motor Vehicles	Summer & 15th
	Gold
Forest Service	Bayshore Way
	Red, Green, Rainbow
Humboldt County	H & 3rd
Courthouse	Gold, Purple, Rainbow, Red
Moose Lodge	Moose Lodge on Campton
	Red
Myrtletown Shops	Myrtle near Vernon
	Rainbow
Redwood Acres	Harris & Hall
	Green, Rainbow
Senior Resouce Center	California & Sonoma
	Gold, Red
Sequoia Park	Sequoia Park on W St
	Red, Rainbow
Social Services	Koster and Washington
	Red
Silvercrest	Tydd near West
	Purple, Green
St. Joseph Hospital	Dolbeer & Russ
	Green
Target	2nd and Y
	Purple
Wharfinger Building	Waterfront Drive & Marina Way
	Red, Rainbow
WinCo	Harris & Elizabeth
	Gold, Red, Green, Rainbow
Zane Junior High	S & Huntoon
	Purple

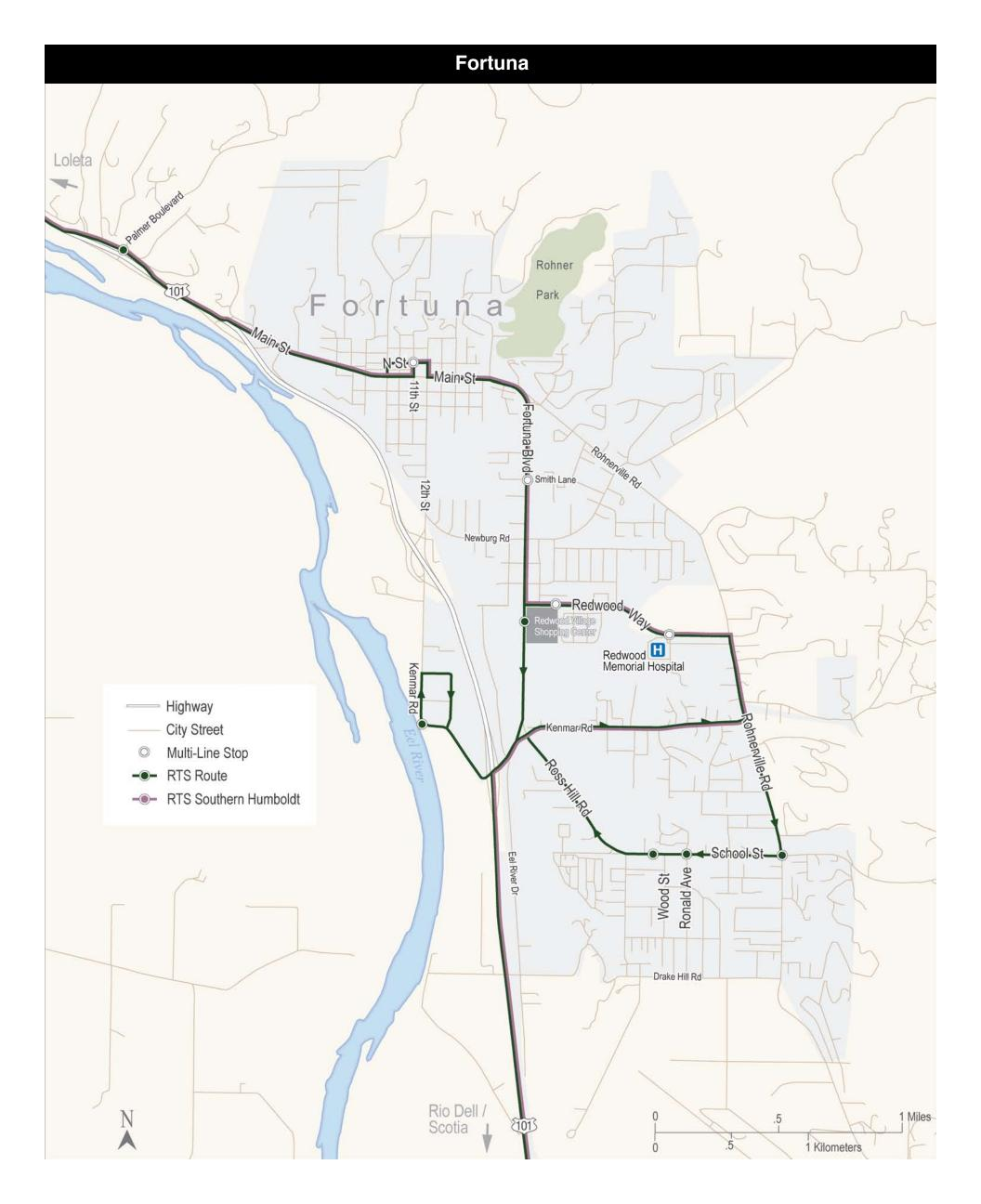
Green Route begins at Bayshore Mall @ 6:37 a.m. and ends service @ 6:44 @ Harris & F The rainbow route operates on Saturdays only, beginning at H & 3rd at 10am, and running hourly until 5pm.

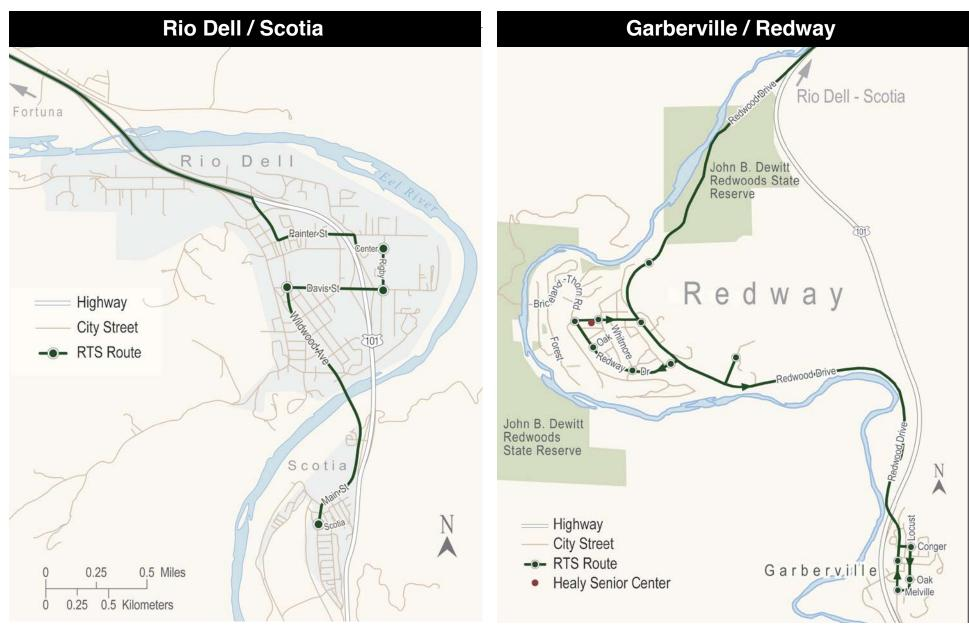




### Spruce Point, Fields Landing, C.R.







Southern Humboldt Transit System service is shown in the RTS Mainline schedule with trips serving towns between the Bayshore Mall and Garberville.

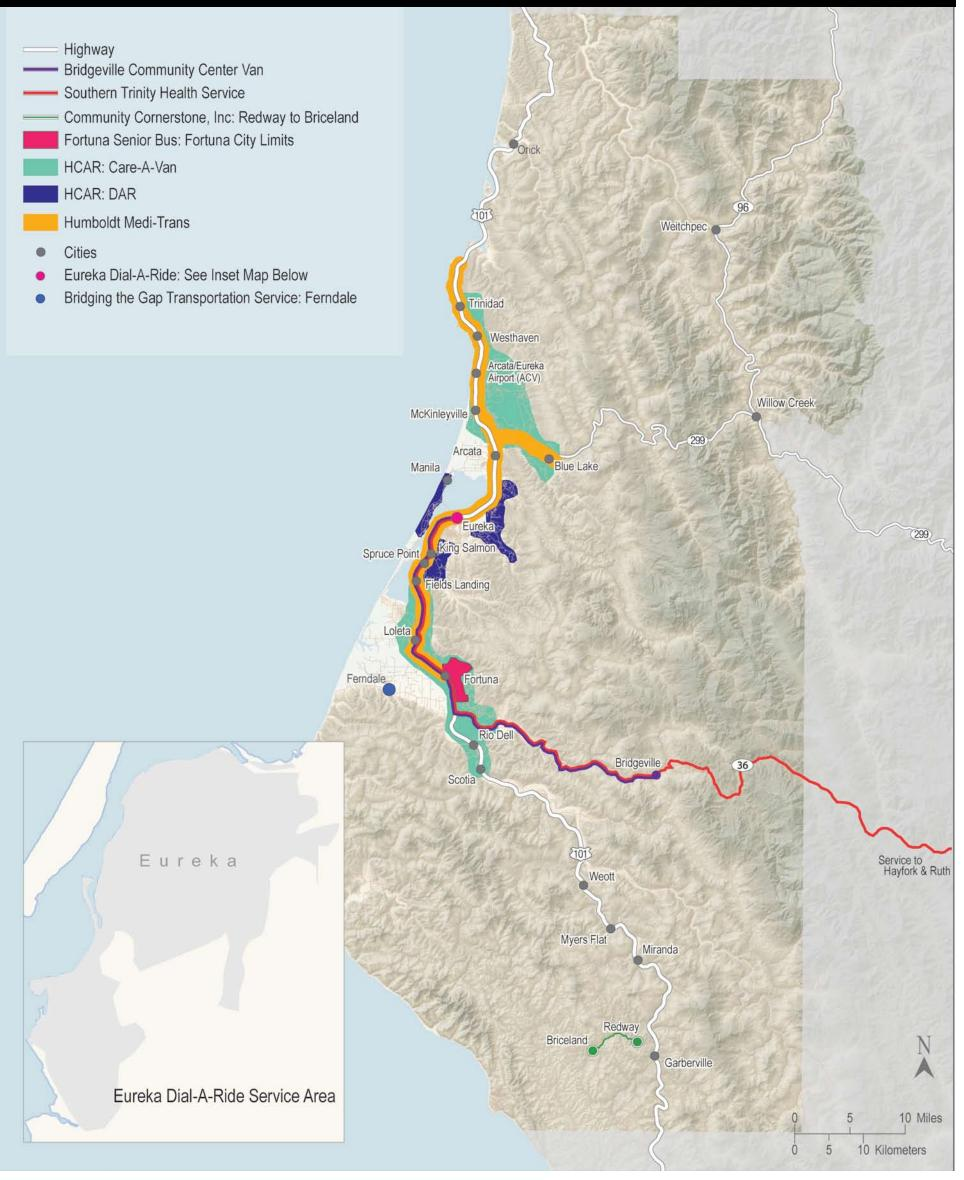
### Southern Humboldt Transit System

Northbound stops Melville and Redwood Dr, Garberville Garberville Shell Conger and Locust Streets, Garberville Redway Shell Redway & Whitmore Redway & Oak Briceland Rd & Redwood Healy Senior Center Phillipsville Fire Department Miranda offramp South Fork High School Myers Flat Miranda Jr. High Weott offramp

### Southern Humboldt Transit System

Southbound stops Weott offramp Miranda Jr. High Myers Flat Miranda General Store Miranda offramp Phillipsville Post Office Redway/Shop Smart Redway Clinic Conger and Locust Streets, Garberville Locust & Oak Melville and Redwood Dr, Garberville

### Humboldt County: Human Service Transportation



## Demand-response, flexible, and specialized services

In addition to scheduled fixed-route services in Humboldt County, there are many "human services transportation" options and ondemand services available. Many of these services are designed to meet particular needs and may be eligibility restricted. The map and tables on this, and the following two pages show available transportation services.

	· ·	portation service	Eligibility	Accessibility	Cost	Contact	Other convises	Pocorvations
Service Bridging the Gap Transportation Service (Ferndale Senior Resource Agency) CARE-A-VAN	CARE-A-	Service hours	Residents of Ferndale only. 62 years and older or must have a disability. Requires dial-a-ride	No information.	Cost In-ferndale trips are cost- free. Siding fee for inter-city travel: Ferndale to Fortuna: \$4 (round trip) Ferndale to Eureka: \$8 round trip (provided trips are no more than 2 hours - No cost	707-786-4141 707-443-7077	lunch program, home- delivered meais, STRONG exercise class, information and resource referral We have the	Recommend reserving travel as far in advance as possible. Service is subject to availability. 24 hour advance
(operated by Humboldt Community Access and Resource Center)	VAN:south of Fields Landing to Scotia as well as the communities of Blue Lake, Trinidad, &		certification from Humboldt Transit Authority			ats@hcar.us www.hcar.us	following departments: Respite, On Going Support, Employment Services, Art Studio, & 3 day programs.	
Dial-a-ride (operated by Eureka City Ambulance)	From from Herrick Ave, Eureka to Clam Beach, McKinleyville	Mon-Fri, 6am-7pm. Saturday, 7:30a- 5:30p.	Requires dial-a-ride certification from Humboldt Transit Authority	ADA accessible.	\$2.80 per trip within a service zone. Additional fare per service zone.	707-442-4555		24 hour advance reservations required.
Dial-a-ride (operated by Humboldt Community Access and Resource Center)	Communities south of Eureka to Fields Landing; Samoa/Manila; Old Arcata Rd; Indianola; & Freshwater	Mon-Sat 7am to 7 pm	Requires dial-a-ride certification from Humboldt Transit Authority	ADA accessible.	DAR the tickets are sold through the transit centers, senior centers, and city hall. As of now the price per ticket is \$2.80.	707-443-7077 ats@hcar.us www.hcar.us	We have the following departments: Respite, On Going Support, Employment Services, Art Studio, & 3 day programs.	24 hour advance reservations required.
Door-to-door airporter	Transportation to and from Arcata/Eureka Airport only. Primary service area is Fortuna to Trinidad. Service to and from other areas may be arranged in	All flights serviced with advanced reservations		No wheelchair lifts, do not provide child safety seats	Cost of transportation is based on area, number of passengers, luggage, pets etc. Example: 2 passengers from Eureka: \$28.00 Payments accepted: Visa, Mastercard, Amercian Express, Discover Cash, and Local Checks	888-338-5497 airporter@suddenlink.net doortodoorairporter.com		24 hour advance reservations.
Fortuna Senior Bus	Within Fortuna city limits.	Saturdays from 9:00am-3:30pm. Office hours are	Available to seniors over the age of 50 or persons with a disabilty which prevents them from driving a vehicle	ADA accessible.		707-725-7625 park@ci.fortuna.ca.us friendlyfortuna.com	)	Reservations for medical appointments may be made 30 days in advance. Other appointments such as hair may be made one week in advance. All other trips may be reserved the day prior
Humboldt Medi- Trans	Humboldt Bay Area: Within Fortuna to Patrick's Point, and East to Blue Lake.	4am-8pm, Mon- Saturday.	Medi-Cal patients. Currently restricted to dialysis patients.	ADA accessible.	Medical covers full cost. No cost to customer.	707-839-3364		Two week advance reservation strongly recommended.

## Demand-response, flexible, and specialized services

Service	Service area	Service hours	Eligibility	Accessibility	Cost	Contact	Other services	Reservations
Community Cornerstone Inc.	From Redway South to Laytonville, from Redway North to Weott. From Redway East to Briceland.	Hours are from 9am to 3pm Monday through Friday	Clients of Community Cornerstone, Inc. only	No information.		707-923-9248 corner@humboldt.net www.communitycornersto ne.org	Supportive Living Skills And a day program for disabled adults.	
Bridgeville Community Center Van		Thursdays only. Depart from Bridgeville at 9:30a. Depart from Eureka ~3:30p.	All are eligible to use service. Priorities given for medical and social service appointments.	No information.	Suggested donation of \$5.	707-777-1775 cstanley@humboldt.k12.c a.us www.bridgevillecommunit ycenter.org		Call at least one day ahead to reserve a seat.
Southern Trinity Health Services	Highway 36 Corridor: Dinsmore, Mad River, Ruth, Hettenshaw Valley, Bridgeville. Service to Eureka and Fortuna	Monday through Friday, schedule varies	No eligibility requirements	No information.	Request donations: Suggested \$5 for longer run routes. \$1 for local routes.	707-574-6616 www.sthsclinic.org/transp ortation.php	Food commodities, primary health care, counseling, and dental health care.	

Service	Services	Service area	Service hours	Eligibility	Contact	Other services
California State Department of Rehabilitation	Financial resources for transportation: provide transportation funds (gas money, bus tickets) to achieve vocational goals.		Monday - Friday, 9- 5pm.	Must have diagnosed impairment with impediments that restrict them from attaining, retaining, or advancing in employment.		
St. Joseph Health System Blue Lake Community Resource Center	Monthly passes for travel on BLRTS.			Blue Lake residents. Low income. Must be used to go to school or work.	707-668-5239	Community Resource Center provides food, phone, fax, and resource referral
Arcata Endeavor	Bus passes provided on a case-by-case basis through the Transportation Assistance Program.	n/a	9am-3pm Mon-Fri (drop- in hours) @ 501 9th Street	-	707-822-5008	
Humboldt Domestic Violence Services	Transportation assistance to law enforcement, medical, and other services. Assistance for transportation services for clients and their families who wish to leave the area.		General client needs - Monday through Friday from 9:00 am to 4:00 pm.	Must be a client of agency to receive transportation assistance.	707.444.9255 dvservices@hdvs.org www.hdvs.org	24 hour crisis line, emergency shelter, safe house, counseling, food and clothing for clients and their children.

## How to use this guide

*Welcome* to the Humboldt County Transportation service guide. This guide contains maps, timetables, and fares for transit services in Humboldt County. This guide also contains information on specialized demand-response service, ADA, private, and human service transportation options such as dial-a-ride, airporter, and rural connection service.

## How to find service information in this guide

If you are looking for general service public transit, identify the service for which you require additional information in the table of contents (page 2) or the region for a more detailed map on page 4.

Specialized on-demand and human service transportation services are listed and described on pages 24-26 of this guide.

## How to use transit maps and timetables

Follow these steps to plan your trip. You can also use Google Transit online to plan a trip if you have access to the internet (see "Online tools to make planning transit trips easy," right).

- 1. Locate your destination on the map.
- Locate where you are traveling from on the map (destination and starting point may be on different maps).
- 3. Identify routes that connect these locations.
- 4. Follow the timetables for these routes, working backwards through the routes. Identify arrival and departure times that connect the routes. Begin by identifying the arrival time and trip for your destination.

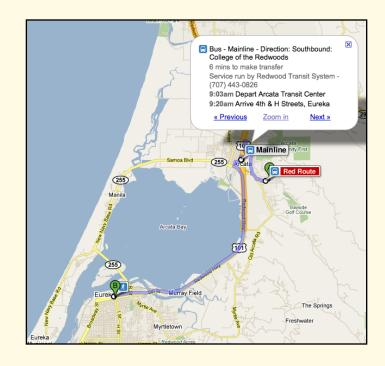
Online trip planning

Transit agency websites include current maps and timetables. These websites are linked from *www.hta.org*. You can choose to use an online trip planner to automate planning your transit itinerary.

### How to use Google Transit

Use the trip planner form at any one of the transit agency websites linked from *www.hta.org* or directly from Google Maps, at *www.google.com/transit*. Enter addresses, intersections, or business/location names for your starting and ending points. Google Transit will provide an itinerary and map that shows walking directions, transit routes, where and when to board the vehicle(s), transfer (including between systems), and where and when to get off.

	and terms & conditions red by Google Transit.
Start	
e.g. 5th & D	Streets, Eureka, CA
End	
	t Street, Arcata, CA
e.g. 1 Harpst	



## About this guide

This guide is produced by Humboldt Transit Authority with support from Redwood Community Action Agency Division of Natural Resources Services, funded by the Caltrans Environmental Justice Program.

The guide was created by Trillium Solutions (www.trilliumtransit.com). Cartography is by the HSU Geospatial Club.



